

# HIGHWAYS ADVISORY COMMITTEE 2 May 2017

Subject Heading:	Complimentary measures to the PSPO project	
CMT Lead:	Dipti Patel	
Report Author and contact details:	Matt Jeary Engineering Technician <u>Matthew.jeary@Havering.gov.uk</u>	
Policy context:	Traffic & Parking Control	
Financial summary:	The estimated cost is approximately circa £7500 per site, subject to feasibility studies and the implementation will be met by Parking Strategy Investment 2017/2018	
The subject matter of this report deals with the following Council Objectives		
Havering will be clean and its environment will be cared for [x] People will be safe, in their homes and in the community [x] Residents will be proud to live in Havering [x]		

This report outlines the observations of officers reviewing the post PSPO (Public Space Protection Order) implementation around 4 school locations, the behaviours of the parents and children as a result, any subsequent displacement to adjacent areas and recommends further courses of action as highlighted in section 4.1 & 4.2 of the Cabinet Report, which was submitted on the 13<sup>th</sup> April 2016.

**SUMMARY** 

#### Wards

Cranham, Hylands, Rainham & Wennington, Upminster

#### RECOMMENDATIONS

- 1. That the Highways Advisory Committee, having considered this report and the representations made, recommends to the Cabinet Member for Environment Regulatory Services and Community Safety that:
- 1.1 The areas and issues surrounding the PSPOs in the observation report contained in Appendix A are noted;
- 1.2 The parking controls for the school areas, shown on the plans in Appendices B-E, and listed below be publicly advertised with any representations received being reported back to the Highways Advisory Committee for their consideration;

# (a) James Oglethorpe School Area (shown on the Plan in Appendix B)

- (i) Proposals be publicly advertised to introduce double yellow lines, for a minimum distance of 10 meters, on all unrestricted junctions and apex bends in Chester Avenue, Peterborough Avenue, St Albans Avenue, Canterbury Avenue, Worchester Avenue, and Winchester Avenue;
- (ii) Proposals be publicly advertised to introduce single yellow lines on the southern side in Litchfield Terrace, between Winchester Avenue and Chester Avenue, operational Monday to Friday 8.00am to 9.30am and 2.30pm to 4.00pm Avenue;
- (iii) Proposals be publicly advertised to introduce single yellow lines on both sides of Chester Avenue to cover the flank walls of the corner properties in Litchfield Terrace, operational between Winchester Avenue and Chester Avenue, operational Monday to Friday 8.00am to 9.30am and 2.30pm to 4.00pm Avenue;
- (iv) Proposals be publicly advertised to introduce a 'No Stopping' order on St. Mary's Lane, between its junction with Front Lane and Pike Lane

#### (b) Parsonage Farm School Area – (shown on the Plan in Appendix C)

- (i) Residents be consulted on the introduction of two wheel footway parking bays in the section of Allen Road between Farm Road and Parsonage Road;
- (ii) Proposals be publicly advertised to introduce double yellow lines at the junction of Abbots Close and Allen Road, operational 'At any time';
- (iii) Proposals be publicly advertised to introduce double yellow lines at the junction of Parsonage Road and Allen Road, operational 'At any time';
- (iv) Proposals be publicly advertised to introduce double yellow lines at the junction of Parsonage Road and Durrants Close, operational 'At any time;
- (v) Proposals be publicly advertised to introduce double yellow lines at the junction of Parsonage Road and Farm Road, operational 'At any time;
- (vi) Proposals be publicly advertised to introduce double yellow lines at the junction of Thorn Lane and King Edward Avenue, operational 'At any time;
- (vii)Proposals be publicly advertised to extend the existing double yellow lines on the western side of Briscoe Road, north of Farm Road, by 10 metres, to alleviate Bus flow issues

## (c) Engayne School Area – (shown on the Plan in Appendix D)

- (i) Residents of Helford Way, The Rodings and Blyth Walk be consulted on being included in the PSPO enforcement area;
- (ii) Proposals to be publicly advertised to introduce single yellow lines on the southern side of Isis Drive operational Monday to Friday 8.00am to 9.30am and 2.30pm to 4.00pm;
- (iii) Proposals be publicly advertised to introduce single yellow lines on the western side of Front Lane, from the existing Bus Stop to the side of No.299, extending southwards to cover the footway fronting no.283, operational Monday to Friday 8.00am to 9.30am and 2.30pm to 4.00pm;
- (iv) Proposals be publicly advertised to introduce double yellow lines on the northern side of Avon Road, between the two junctions of Severn Drive, be dealt with in the Upminster CPZ review for the Cranham Ward;
- (v) That the parking facilities in Marlborough Gardens, Avon Road, fronting the shops, and in Moultrie Way be reviewed separately

## (d) Wykeham School Area – (shown on the Plan in Appendix E)

- (i) introduction of single yellow lines in Albany Road between Dorian road and Hornchurch Road operational Monday to Friday 8.00am to 9.30am and 2.30pm to 4.00pm;
- (ii) Proposals be publicly advertised to introduce double yellow lines at the junction of Strathmore Gardens and Upper Rainham Road, operational 'At any time';
- (iii) Proposals be publicly advertised to introduce double yellow lines at the junction of Rainsford way and Hornchurch Road, operational 'At any time';
- (iv) Proposals be publicly advertised to introduce double yellow lines at the junction of Fairfield Close and Dorian Road, operational 'At any time';
- (v) Proposals be publicly advertised to introduce double yellow lines at the junction of Albany Road and Chestnut Avenue, operational 'At any time';
- (vi) Proposals be publicly advertised to introduce double yellow lines at the junction of Acacia Avenue and Chestnut Avenue, operational 'At any time';
- (vii)Proposals be publicly advertised to introduce double yellow lines at the junction of Dorian Road and Vicarage Road, operational 'At any time';
- (viii)Proposals be publicly advertised to introduce double yellow lines at the junction of Albany Road and Adelphi Crescent, operational 'At any time';
- (ix)Proposals be publicly advertised to introduce double yellow lines at the junction of Albany Road and Broadstone Road, operational 'At any time';
- (x)Proposals be publicly advertised to introduce double yellow lines at the junction of Mansard Close and Saunton Road, operational 'At any time';
- (xi)Proposals be publicly advertised to introduce double yellow lines at the junction of Mansard Close where its East/West arm meets its North/South arm, operational 'At any time'
- 2. Members note that the estimated cost for this current proposal for the detailed consultation as set out in this report is circa £7,500 per PSPO site, and will be met from the Parking Strategy Investment 2017/18.

#### REPORT DETAIL

# 1.0 Background

- 1.1 The "school run" is a period of significant traffic chaos at many school locations and their surrounding areas in Havering, just as it is across the United Kingdom. The situation poses dangers to children due to irresponsible and selfish parking and vehicle manoeuvring. However, conventional parking enforcement regulations were significantly curtailed by the Deregulation Act 2015. The 2015 Act limits the use of CCTV to enforce some of the more serious types of illegal parking and provides for greater "grace" periods before a penalty can be issued. Those factors therefore all but allow the stopping of vehicles in areas around schools for a time before a penalty can be issued and this increases the probability of an accident involving children, parents or carers.
- 1.2 Parking contraventions previously monitored and enforced by CCTV now need to be monitored and enforced by a Civil Enforcement Officer (CEO) who observing from the kerbside manually issues a Penalty Charge Notice (PCN) on site. That process is time consuming and frequently provides an opportunity to illegally park for up to ten minutes without a penalty.
- 1.3 The Council has embarked on a substantial School's Expansion Programme, which is currently focusing on Primary Schools across the Borough. This programme may further compound the already identified issues, due to increased pupil numbers and associated traffic flow and parking. The net result of the previously noted legislative changes are that at many schools it is becoming almost impossible to issue a PCN to illegal, obstructive and inconsiderate parking, which has increased and therefore congestion and hazards are more common during the school run. Officers believe that this is creating an unsafe environment for school children and their parents or carers.
- 1.4 There had been much media interest in introducing PSPOs (Public Space Protection Orders), which is supported by the Antisocial Behaviour Crime and Policing Act 2014. This provision around the schools site has been supported and well received by the general public. The PSPO initiative has also created huge interest from Local Authorities across the country. PSPOs were introduced around Wykeham Primary School on 7<sup>th</sup> November 2016, The James Oglethorpe School and Parsonage Farm Primary School on 14<sup>th</sup> November 2016, and delayed due to unforeseen circumstances at Engayne Primary School on the 16<sup>th</sup> January 2017 with all subject to a 2 week grace period before FPNs (Fixed Penalty Notices) are issued.

#### 2.0 Responses received

The consultation results of the Phase 1 implementation were previously presented at Cabinet on 13<sup>th</sup> April 2016 in the report entitled 'Improving the safety of our schools across the Borough.'

#### 3.0 Staff Comment

3.1 Officers have reviewed the effects of the PSPO project implementation, and the findings and recommendations of these are outlined in Appendix A.

- 3.2 At Wykeham Primary School, it has been noted that since the Tesco shopping centre in Hornchurch Road have offered parking facilities for parents dropping their children at the Rainsford Way entrance to the School, it has created a new 'desire line' for parents and children crossing the four lanes of Hornchurch Road. It is felt that this issue would require significant funding to look at the options to deal with the uncontrolled crossings by parents and their children in this section of Hornchurch Road, which causes safety concerns.
- 3.3 However, it was noted by one of the local Ward Councillors on the 1<sup>st</sup> December 2016, before the inception of the Engayne Primary School' PSPO area, that there was excessive congestion in Avon Road, affecting the local 248 Bus Service. This PSPO has been warmly welcomed by all, but has exasperated the traffic flow issues on the stretch of Avon Road between the two junctions of Severn Drive. It is suggested that this particular issue and a similar issue on Front Lane are dealt with swiftly and in consultation with the Ward Members. As this is the case, this area of Avon Road will be dealt with in the current Upminster Parking Zone review, for the Cranham Ward.
- 3.4 On the 29<sup>th</sup> March 2017, this report was circulated to all of the Ward Councillors of where the four schools are located, and the following responses were made:
  - 1) By a Ward Councillor from the Hylands Ward: -

"With regards to the PSPO complimentary measures report for Wykeham School, we met to discuss these. At that meeting, the extension of the Central Reservation in Hornchurch Road at the end of Rainsford Way was discussed, and agreed that this would stop traffic using Strathmore Gardens and Rainsford Way as a cut through and stop illegal right turns out onto Hornchurch Road.

In your report, there is no mention of speeding traffic in Strathmore Gardens and Rainsford Way, and it being used as a cut through to avoid the traffic lights at Roneo Corner.

The Island at the end of Rainsford Way at the end of Hornchurch Road needs to have the signs swapped around so no U-turn is visible as a car turns out of Rainsford Way as this will be upgraded into a MTC site in future.

Could you please let me know if the extending of the Island in Hornchurch Road has been given the green light to go ahead and if so, when?

There is also mention in your summary report of Chester Avenue, I am assuming that this is Chestnut Avenue, and I would also like to point out that this Road is also used by parents who drop off/pick up their children from the Albany School, as is Albany Road, Adelphi Crescent, Broadstone and Hartland. "

We responded to the Councillor, implying that some of the measures would be implicated immediately for the signing (the order has been raised) on the island in Hornchurch Road and more infrastructure based or traffic related measures would need additional funding and will be investigated by the Highways Department as was discussed at the meeting on the 24<sup>th</sup> January 2017.

2) By a Ward Councillor from the Cranham Ward: -

"Thank you for this. This appears to have addressed the current pressure points. However there is the potential to displace the problem elsewhere."

3) By a Ward Councillor from the Hyland Ward: -

"I cannot see any problems for the proposals around Wykeham School."

#### **IMPLICATIONS AND RISKS**

#### 4. Financial implications and risks:

- 4.1. This report is asking HAC to recommend to Lead Member the implementation of the above scheme as advertised.
- 4.2. The estimated cost of implementing the proposals, including physical measures and advertising costs, as described above and shown on the attached plan is £7500 per site, total of £30,000 for all proposals at all school locations. The costs will be met from the Parking Strategy Investment 2017/18.
- 4.3. The costs shown are an estimate of the full costs to implement a scheme should it be ultimately implemented. It should be noted that further decisions may be made following a full report to the Committee and with the Cabinet Member approval process being completed where a scheme is recommended for implementation.
- 4.4. Total costs will need to be contained within the specified budgets.

#### 5. Legal implications and risks:

- 5.1. The Council's power to make an order regulating or controlling vehicular traffic on roads is set out in Part I of the Road Traffic Regulation Act 1984 ("RTRA 1984").
- 5.2. The Council's power to make an order for the provision of parking places on a road is set out in Part IV of the RTRA 1984.
- 5.3. Before an Order is made, the Council should ensure that the statutory procedures set out in the Local Authorities Traffic Orders (Procedure) (England & Wales) Regulations 1996 (SI 1996/2489) are complied with. The Traffic Signs Regulations and General Directions 2002 govern road traffic signs and road markings.
- 5.4. Section 122 RTRA 1984 imposes a general duty on local authorities when exercising functions under the RTRA. It provides, insofar as is material, to secure the expeditious, convenient and safe movement of vehicular and other traffic (including pedestrians) and the provision of suitable and adequate parking facilities on and off the highway. This statutory duty must be balanced with any concerns received over the implementation of the proposals.

- 5.5. In considering any responses received during consultation, the Council must ensure that full consideration of all representations is given including those which do not accord with the officers' recommendation. The Council must be satisfied that any objections to the proposals were taken into account.
- 5.6. In considering any consultation responses, the Council must balance the concerns of any objectors with the statutory duty under section 122 RTRA 1984.

### 6. Human Resources implications and risks:

6.1. It is anticipated that the enforcement activities required for these proposals can be met from within current staff resources.

# 7. Equalities implications and risks:

- 7.1. The Council undertook a postal consultation with residents to ascertain the amount of support to introduce Parking controls within the affected area.
- 7.2. Parking controls have the potential to displace parking to adjacent areas, which may be detrimental to others, including older people, children, young people, disabled people and carers. The Council will be monitoring the effects of the scheme to mitigate any further negative impact.
- 7.3. There will be some visual impact from the required signing and lining works. Where infrastructure is provided or substantially upgraded, reasonable adjustments should be made to improve access for disabled people, which will assist the Council in meeting its duty under the Equality Act 2010.

#### **BACKGROUND PAPERS**

# Appendix A

# Public Space Protection Order (PSPO): School Review Analysis

The introduction of the Public Space Protection Order (PSPO) has caused displacement in the neighbouring roads in proximity to the each of the following school sites: Engayne, James Oglethorpe, Parsonage Farm and Wykeham. As a result, Havering Council will be, controlling and managing any resulting traffic displacement in these locations and counteract potential residential dissatisfaction.

Engayne Primary School: Go-Live date 16th January 2017.

In Zone	Roads out of the Zone affected by displacement
Clyde Crescent	Avon Road
Kennet Close	Blyth Walk
Humber Drive	Colne Valley
Severn Drive(partial to the junction of Isis	Dee Close
Dr)	
	Front Lane
	Helford Way
	Isis Drive
	Mersey Avenue
	Nyth Close
	Stour Way
·	The Rodings
	Tyne Close

James Oglethorpe Primary School: Go-Live date 14<sup>th</sup> November 2016

In Zone	Roads out of the Zone affected by displacement
Ashvale Drive	Canterbury Avenue
Ashvale Gardens	Chester Avenue
Westbury Terrace	Peterborough Avenue
	Lichfield Terrace
	St Albans Avenue
	Winchester Avenue
	Worcester Avenue

Parsonage Primary School: Go-Live date 14th November 2016

In Zone	Roads out of the Zone affected by displacement
Allen Road	Abbots Close
Farm Road	Allen Road (N of junction Farm Road)
Briscoe Road	Briscoe Road (N of junc Farm Road)
Kenway	King Edward Avenue
Kenway Close	Parsonage Road
Kenway Walk	
West View Close	

# Wykeham Primary School: Go-Live date 7th November 2016

In Zone	Roads out of the Zone affected by displacement
Barton Road	Albany Road
Mansard Close	Adelphi Crescent
Staunton Road	Chestnut Avenue
Strathmore Gardens	Dorian Road
Rainsford Way	Fairfield Road

#### **Method of Analysis**

The Havering Council Street Management Unit was commissioned to monitor PSPO displacement to provide efficient parking controls outside of the restricted zones around the neighbouring school roads. This analysis was conducted by way of dip sample reviews on the available data.

#### **Project Engineer Observations**

Project engineers provided their collective observations which gathered a mixed study of PSPO related displacement traffic. This analysis was heavily dependent on the varying locations, restriction times and days during the analysis period.

#### **Common Displacement Offence Types:**

Throughout early PSPO displacement analysis, the most common infringements with the potential to risk the health and safety of the public on route to and from the school premises are as follows:

- Parking across kerbs and parking private properties.
- Dangerous or inconsiderate parking.
- Dangerous three point turn manoeuvres in close proximity to citizens.

The tables below capture common PSPO related displacement activity across each of the neighbouring PSPO school areas.

#### **Dangerous Parking:**

Evidence was gathered to show marked inconsiderate parking on the junctions of various roads causing increased hazardous blind spots to drivers. In addition, it is reported that this has had an impact on TfL bus routes, as well as causing congestion on narrowing roads. This traffic contravention activity is considered as the main requirement for protecting junctions and implementing double yellow lines.

# Parking on / across dropped kerbs and on private properties:

Numerous residents have raised dissatisfaction concerning drivers parking on their private land and state this is significantly increased a fortnight after weeks after the implementation of PSPO. These residents suggest parents are taking advantage by parking across dropped kerbs while they attend work. Moreover, this has escalated to parents parking on their private properties in order to drop off and or pick up their children during the restriction times. This activity is quite prevalent in the Parsonage area.

# Three Point Turn – close proximity to parents and children:

During the review period, there were only a couple of incidents of dangerous U turns being performed in close proximity to parents and children. This is in marked contrast to the numerous identifiable incidents of dangerous and inconsiderate parking. This gives an indication of a marked reduction of hazardous driving in comparison to anti-social driving within the PSPO zones.

#### **Enforcement Officer Observations**

After the inauguration of the PSPO, the Street Management Enforcement Officer (EO) has routinely conducted additional operational analysis outside of the PSPO zones to identify displacement, as well as undertaking analysis within the prohibited zones. The EO gathered operational traffic data collected both from public members, civil staff (namely TfL), Civil Enforcement Officers (CEOs), and general local residents.

#### **Blue Badges**

It has been reported that there is a current frequent misuse of blue badge parking at the school sites. Blue badges are being issued to people who are not associated and registered to the PSPO schools in question. There have been some reports about blue badge holders owning international based documents which are being displayed at the school sites. Additionally, it has been identified that some drivers are using individual family member' badges without them being accompanied by the owner in the vehicle, which amounts to fraudulent uses of the badge. There were no observations in regards to blue badge misuse identified at Parsonage and Wykeham.

#### **Congestion Times**

In accordance to the EO's findings, there is a current trend concerning PSPO displacement times which results in a school parking rush hour for up to one hour at each of the neighbouring PSPO school areas. This congestion regularly occurs around 08:10 and then vehicles disperse from the area after 09:10. The build-up throughout the afternoon restriction times tend to occur for 1 hour from around 14:40 to 15:40.

It is reported that parents and/or guardians arrive at the site in questions 15 minutes before the restricted operational times. This has had significant impact on residents who reportedly assert they endure increased difficulty leaving or accessing their private land due to inconsiderate parking across their private land and dropped kerbs.

The estimated time of illegal parking on driveways occurs between 1 to 5 minutes. The increase of this this activity has gradually resulted in complaints made to the CEOs and has also resulted in official grievances made to the Havering Council PSPO enquires, a month after the implementation of the scheme.

## Parsonage Primary School: Project Engineer Review Analysis

#### **Summary recommendations**

The current analysis on PSPO displacement activity shows there is a possibility for parents to park in close proximity to the schools outside the zone due other geographical layout of the restriction zone and local terrain. However, a significant number of these individuals generally park legally in available spaces around on these roads. However, this is the main cause of congestion adjacent to or opposite to the PSPO zones, with road narrowing and residential dissatisfaction.

There is a requirement for double yellow lines on the junction of Abbotts Close and Allen road, to improve controls allowing restriction of people parking in these spots, to improve sight lines and negate potential fatalities or accidents to pedestrians and school children. People are currently parking on both sides of the road reducing the road's width and therefore presenting general difficulty accessing Parsonage Road.

**Allen Road:** It has been reported that parents are parking in these areas in both morning and afternoon sessions. This presents a safety risk to pedestrians who are attempting to cross the road as it creates a blind point which obscures oncoming cars. There is requirement for two wheel parking bays on both sides of the north end of Allen road to decrease the number of cars parking in spaces which ultimately aim to reduce the narrowing. This will disperse parking traffic as akin to bays implemented on neighbouring Abbotts Close and the southern end of Parsonage Road.

**Abbotts Close:** There is a lesser occurrence of displacement parking on the north end of this road. This may be a result of available two wheel parking bays which controls parking congestion. Double Yellow lines will be implemented on both sides of the road to reduce parking congestion and road narrowing.

**Briscoe Road:** Briscoe road on the south western kerb line, north of the junction with Thorne Lane and Farm Road, double yellow lines should be extended to increase the turning capacity of buses as they exit Thorne Lane and traverse northbound. There is notable displacement adjacent to the bus stop where the single yellow line to match PSPO times of operation.

**Farm Road:** Parents and/or guardians are parking on the boundary or edge of the PSPO zone to be in close proximity with the school. However this has narrowed the top end of this road and junction both Briscoe and Allen Road due to drivers' tendency to park in parallel causing narrow width of carriage way. This means drivers have to slow down which jeopardises access for emergency vehicles and also residents with difficulty getting out of their driveways. It has been reported that people were parking on parallel roads to PSPO route but this occurred further down than expected. Parking occurred on King's Avenue and Briscoe Road.

# The James Oglethorpe Primary School: Project Engineer Review Analysis

#### **Summary recommendations**

All the unrestricted junctions and apexes of bends in Chester Avenue, Peterborough Avenue, St Albans Avenue, Canterbury Avenue, Worcester Avenue, Winchester Avenue and Lichfield Terrace should be restricted with double yellow lines for a minimum distance of 10 metres. Large areas of footway in most of the roads in the cathedral estate are constructed with paving slabs from property boundary to kerb edge and certainly areas of these slabs or sides of roads would benefit from the footways being hardened to enable footway parking and improving traffic flow.

**Ashvale Gardens:** It has been reported that parents and/or guardians are escorting their children through the local park using a pathway through the park to gain access into Ashvale Gardens (as indicated in yellow on the James Oglethorpe map). A 'No Stopping' order on St Mary's Lane will be investigated in order to ascertain parking issues that may potentially occur on St Mary's Lane.

**Chester Avenue**: Parents and/or guardians are parking on junction of Chester Avenue and Peterborough Avenue causing a potential hazard on the northern corner where Chester Avenue meets Peterborough Avenue but there are potential problems on the whole length of this road. It is suggested that single yellow lines are put in that match the peak times of the PSPO operation.

**Peterborough Road:** It has been identified that this road is generally free from traffic parking as there is a tendency for people to park at the roads north of Westbury Terrace as this is in close proximity to the school. However, there is parking on both sides of the north side of this road and prevents cars turning out due to poor visibility. It is anticipated there will be natural displacement the implementation of the complimentary measures.

**Lichfield Terrace:** People are parking in every space available on this road and resulting in congestion during the peak restricted times. Residents have informed Council representatives there is increased parking on these roads. There is a two traffic issue on this road and it would be preferred that passing places are created using single yellow line options that match the peak time of the PSPO operation.

**Winchester Avenue:** Parents are parking in the lower end of Winchester Avenue and accessing the pathway in the field. This may cause a hazard as some parents are using the crossing points haphazardly to reach Ashvale Gardens. Junctions should be protected with double yellow lines.

**Wykeham Primary School: Project Engineer Review Analysis** 

#### **Summary recommendations**

It was reported project engineers discovered displacement between Albany road between Dorian Rd and Hornchurch Road (A124) the displace between school times could be from Wykeham or St Mary's catholic primary school and this will take an advanced parking beat survey to clarify. There is a need for passing places along the length of Albany Road which will best be complimented by passing places of single yellow lines that match the PSPO order times. Double yellow lines should be put on all junctions connected to this terrain.

**Albany Road:** The northern and southern end of this road does not experience any parking displacement. Double yellow lines will be implemented on the junction of Chestnut Avenue in order to discourage parking at this point and disperse parking further towards the southern part of this road. Additionally, double yellow lines will also be placed on the entry of Broadstone Road to discourage parking. Single yellow lines will be introduced on Albany Road in various places to be assessed to facilitate passing places. The times of operation will match the PSPO to limit dissatisfaction from residents.

**Chestnut Avenue:** This road serves both Wykeham Primary school and the Park lanes nursery (via Mansard Close and the alleyway between 81 and 83 Chestnut Avenue). It is suggested that single yellow lines are put in that match the peak times of the PSPO operation.

**Dorian Road:** Due to the displacement into Dorian Road it is recommended that the slabbed areas of footway are hardened to enable footway parking bays to be installed and for the junction of Vicarage Road and Dorian Road to be restricted with double yellow lines for 10 metres on all four arms of the junction. Further to this, it is felt that the footways in Fairfield Close should have

areas of footway hardened to enable footway parking and for the junction of Fairfield Close and Dorian Road to be restricted for 10 metres on all arms of the junction, with the restrictions extending into Fairfield Close, on its eastern side to the northern boundary of no.1.

Hornchurch Road: There is minor parking displacement on the north end of Adelphi Crescent on junction of Albany Road. Double Yellow lines are required to disperse parking further down this road or encourage parking on the middle stretch of Albany road. There is a desire line from Tescos supermarket which will facilitate a new crossing point to assist parents and children crossing into Rainsford Way. This would take significant funding which would require regeneration of the section of road between Roneo Corner and Albany Road with the majority of the funding to come from TfL in order to upgrade crossing facilities and traffic light sequences after junction remodelling. The Island at the end of Rainsford Way at the end of Hornchurch Road needs to have the signs swapped around so no U-turn is visible as a car turns out of Rainsford Way as this will be upgraded into a MTC site in future.

**Engayne Primary School: Project Engineer Review Analysis** 

#### **Summary recommendations**

It was reported project engineers discovered displacement adjacent to both Humber Drive (as far west as Mersey Avenue) and Severn Drive (as far north as Isis Drive) the displacement is clear that it is for the Engayne Primary School. However, the displacement that is found south of Avon Road could be displacement from Engayne Primary School or Hall Mead School and this will take an advanced parking beat survey to clarify. There is a need for passing places along the length of Front Lane and Marlborough Gardens which will best be complimented by passing places of single yellow lines that match the PSPO order times. Double yellow lines should be put on all junctions connected to this terrain.

**Avon Road:** The southern end of this road suffers parking major displacement especially just west of the uncontrolled zebra crossing on the northern kerbline. It is recommended that Double Yellow Lines are added here to deter any parking to allow the smooth flow of traffic. Additionally, a consultation should be undertaken for the parking areas outside the shops to see if some P&D would facilitate a faster turnover for businesses.

**Blyth Walk:** There is severe congestion in this road and this road should be considered to be added to the PSPO order.

**Colne Valley:** There has not been any perceived displacement noticed in Colne Valley.

**Dee Close:** There were a few minor parking issues noticed, but none significant enough to warrant introduction of parking measures, but remarking of footway bays should be done.

**Front Lane:** There is a noticeable amount of displaced parking, whereby the parents and children are using the alleyway between Front Lane and Clyde Crescent, as a route to School. Front Lane would benefit from extending the Double Yellow Lines on the western side of Front Lane until they meet the Bus Stop Clearway.

**Helford Way:** There is severe congestion in this road and this road should be considered to be added to the PSPO order.

**Isis Drive:** There is excessive parking displacement in Isis Drive and this coincides with the times of operation with the PSPO. It is suggested that a single yellow line is implemented in this road to

prevent congestion with some marked bays that match the PSPO times of operation to alleviate parking for the residents.

**Mersey Avenue:** There is minor parking displacement on the north eastern end of Mersey Avenue where it meets Humber Drive, but there are no serious concerns that justify the introduction of parking restrictions within this road, but it will be monitored.

**Nyth Close:** There is no perceived parking displacement in this road, but this road will be monitored.

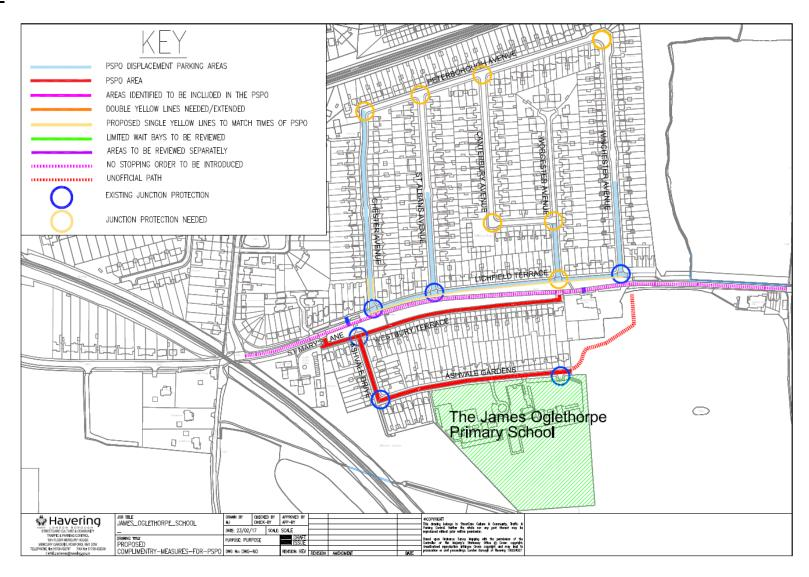
**Stour Way:** There is some serious displacement at the junction of Stour Way and Isis Drive.

**The Rodings:** There is severe congestion in this road and this road should be considered to be added to the PSPO order.

**Tyne Close:** There is no perceived parking displacement in this road, but this road will be monitored.

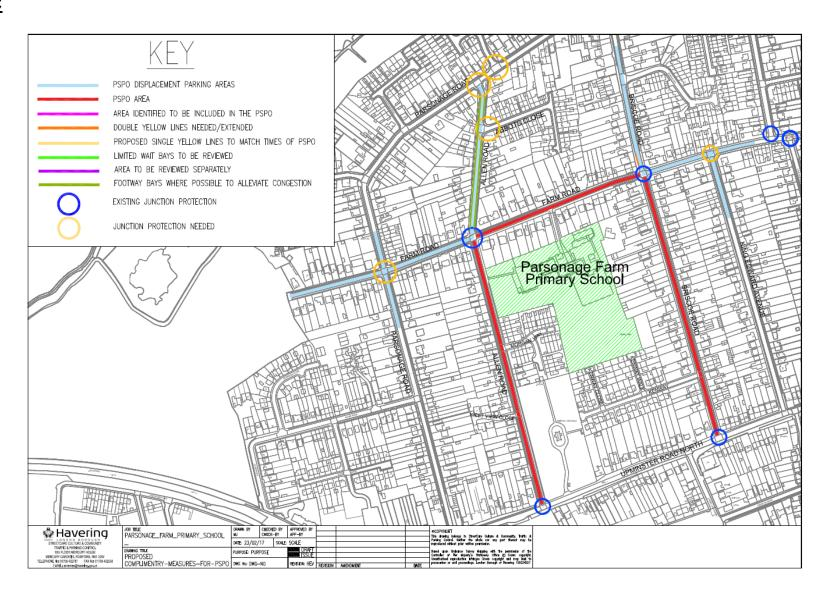


# **Appendix B**

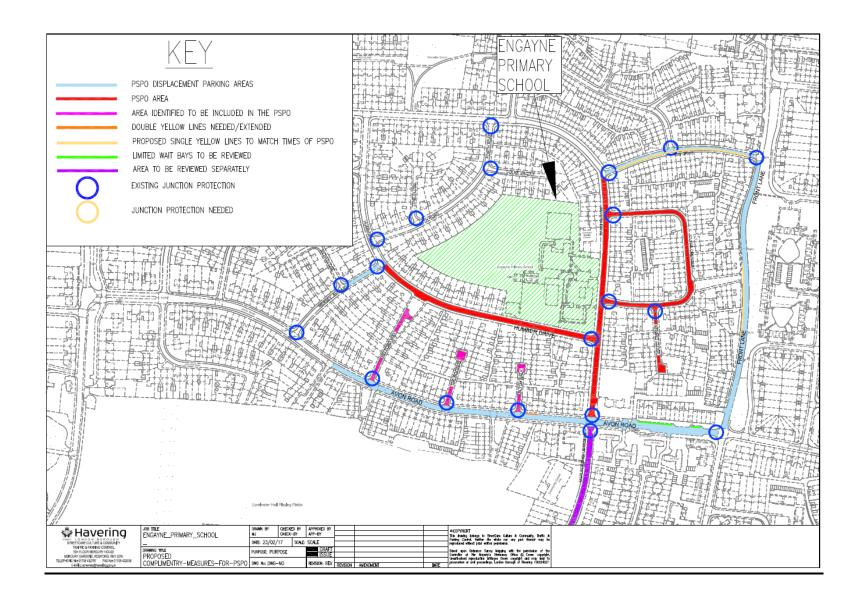




# Appendix C



# **Appendix D**





# Appendix E

